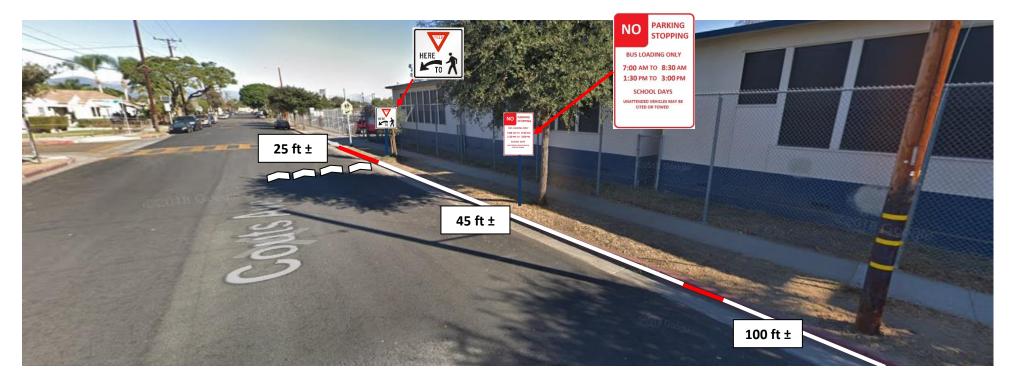


EXHIBIT 1A: Couts Avenue Curb / Street Markings & Sign Placement (Proposed School Bus and Passenger Loading & Unloading Zone) – AERIAL VIEW EXHIBITS



<u>EXHIBIT 1B</u>: Couts Avenue Curb / Street Markings & Sign Placement (Proposed School Bus and Passenger Loading & Unloading Zone) – *STREET VIEW* EXHIBITS City Council Agenda Staff Report – Meeting of 01/08/2019

Revised Bandini Elementary School – Parking & Traffic Control Implementation Plan



EXHIBIT 2A: Couts Avenue Curb / Street Markings & Sign Placement (Proposed School Bus Loading & Unloading Zone) – AERIAL VIEW EXHIBITS City Council Agenda Staff Report – Meeting of 01/08/2019

Revised Bandini Elementary School – Parking & Traffic Control Implementation Plan

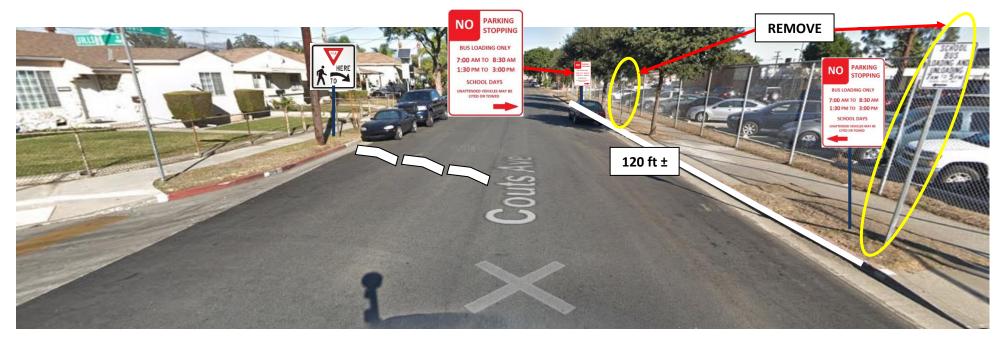


EXHIBIT 2B: Couts Avenue Curb / Street Markings & Sign Placement (Proposed School Bus Loading & Unloading Zone) – STREET VIEW EXHIBITS



Remove obsolete signs

Remove existing yellow curb (equipment & supply loading and unloading)

EXHIBIT 3A: Reconfigure of Kinsie Street Equipment & Supply Loading and Unloading Zone AND Removal of Obsolete Signs – AERIAL VIEW EXHIBITS



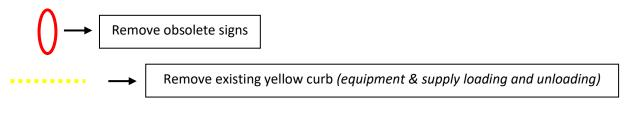


EXHIBIT 3B: Reconfigure of Kinsie Street Equipment & Supply Loading and Unloading Zone AND Removal of Obsolete Signs – STREET VIEW EXHIBITS